

The 4th International Geography Symposium BOOK OF PROCEEDINGS

A CONTRACTOR OF STREET

23-26 May, 2016 Kemer - Antalya - Turkey Editors Recep EFE İsa CÜREBAL László LÉVAI

16

ISBN 978-605-66576-1-0



GEOMED 2016 4th International Geography Symposium

May 23 - 26, 2016 - Kemer, Antalya, TURKEY

BOOK OF PROCEEDINGS

Editors Recep EFE, İsa CÜREBAL, László LÉVAI

ISBN 978-605-66576-1-0

DISCLAIMER

Views expressed by the authors of papers in this Book of Proceedings, do not represent the views of the editors, or of GEOMED2016 Symposium. No content responsibility lies with Symposium Committee, or their members as organizers of the conference. Whilst all papers were subjected to a review process, accuracy of information and the content of papers, remains the responsibility of the authors.

Page and Text Design: İsa Cürebal



International Scientific Advisory Committee

Abdalla Abdsalam AHMED - Water Resources, UNESCO Habib AHMAD - Hazara University, Pakistan Mehmet ARSLAN - Al-Farabi Kazakh National University, Kazakhstan Eyüp ARTVİNLİ - Eskişehir Osmangazi University, Turkey Seved Esmaeil ASGHARPOUR - Islamic Azad University, Iran Ibrahim ATALAY - Mehmet Akif University, Turkey Emin ATASOY - Uludag University, Turkey Dan BALTEANU - Romanian Academy, Romania Gideon BIGER - Tel Aviv University, Israel Stanley D. BRUNN - University of Kentucky, USA Helmut BRÜCKNER - University of Marburg, Germany Eric CORIJN - Vrije Universiteit Brussel, Belgium Andrej ČERNE - University of Ljubljana, Slovenia İsa CUREBAL - Balikesir University, Turkey Tuncer DEMİR - Akdeniz University, Turkey Uğur DOĞAN - Ankara University, Turkey Mimoza DUSHI - University of Pristina, Kosovo Recep EFE - Balikesir University, Turkey A.Evren ERGINAL - Ardahan University, Turkey Abd-Alla GAD - NARSS, Egypt Ibrahim Farida HANUM - Universiti Putra, Malaysia Pua Bar KUTIEL - Ben Gurion University, Israel Darrel MADDY - University of Newcastle, UK Laila MANDI - CNEREE - University Cadi Ayyad, Morocco Lia MATCHAVARIANI- Tbilisi State University, Georgia René MATLOVIČ - University of Presov, Slovakia **Ouessar MOHAMED - Institut des Régions Arides, Tunisia** Gulnara NYUSSUPOVA - Al-Farabi Kazakh National University, Kazakhstan Takashi OGUCHI - University of Tokyo, Japan Nizar OMRANI - Arid Land Institute, Tunisia Hasan ÖZDEMİR - Istanbul University, Turkey Munir ÖZTURK - Ege University, Turkey Galina N. PARANINA - Herzen State University, Russia Fantina TEDIM - University of Porto, Portugal Aigul TOKBERGENOVA - Al-Farabi Kazakh National University, Kazakhstan Jorge Batlle SALES - University of Valencia, Spain Abdullah SOYKAN - Balıkesir University, Turkey Witold WILCZYNSKI - Pedagogical University of Kraków, Poland

Local Organizing Committee

Ibrahim ATALAY - Mehmet Akif Ersoy University Recep EFE - Balıkesir University Abdullah SOYKAN - Balıkesir University Isa CÜREBAL - Balıkesir University Murat POYRAZ - Ahi Evran University Mehmet Ali EROĞLU - Akdeniz University Belkiya ERCAN – Esri Turkey

CONTENTS / İÇİNDEKİLER

BIOGEOGRAPHY	
The Approximation of Upwellingward and Blooming Algae to Biofuel Development in	
Southern Makassar Strait Indonesia	15
Muhamad Iqbal JANUADI PUTRA, Aji WICAKSONO, Wahyu WIDI ASTUTI,	
RAHMAWATI	
A Successful Application on Zoogeography: Protection of the Existance of Northern Bald	
Ibis (Geronticus eremita) / Türkiye'de Zoocoğrafya Alanında Başarılı Bir Uygulama:	
Kelaynak (Geronticus eremita) Varlığının Korunması	
Güven ŞAHİN, Arife KARADAĞ	
Comparision of Essential Oil Composition of Ripe Berry Samples of Two Different	
Juniper Taxa in the Lakes District (Turkey) / Göller Yöresi Sınırlarında Yayılış Gösteren	
İki Farklı Ardıç Taksonuna Ait Olgun Kozalakların Uçucu Yağ Bileşimlerinin	
Karşılaştırılması	
Uysal Utku TURHAN, Alican ÇIVĞA, Aslan MERDİN, Serkan GÜLSOY	
Dragor's Inhabitants / Dragor'un Sâkinleri	51
Filiz MEHMETOĞLU	
CLIMATOLOGY	
Basic Climate Forcing Factors from the Thermodynamic Point of View	58
Eteri P. KVACHANTIRADZE	
Grain Yield as an Indicator of The Drought in Kazakhstan	68
Vitaliy SALNIKOV, Paizhan KOZHAHMETOV, Aigul ABUGALIEVA, Galina	
TURULINA, Tamara TAZHIBAYEVA, Svetlana POLYAKOVA	
The Surface Heat Island Effect of Urbanization: Spatial - Temporal Analysis	80
Aliihsan SEKERTEKIN, Senol Hakan KUTOGLU, Aycan Murat MARANGOZ,	
Sinasi KAYA	
Water Resources Affected By Human Interventions And Climate Change: A Case Study	
Bakırçay River Basin / Bakırçay Havzasında İnsan Müdahaleleri ve İklim Değişikliğinin	
Su Kaynakları Üzerine Etkisi	88
Semra SÜTGİBİ	
ECOLOGY	
Modern Ecological Condition of Lake Balkhash	100
Bazar AKMOLDAEVA, Oketay SAGHYMBAY, Salavat DUISENBAEV	
Handling of Solid Residues in the Federal University of the Bahia (Brasil)	110
Sérvulo José Magalhães BARROS, Jucelia Campista da Silva PEREIRA Claudia	
Moreira GARCIA	
Construction of Soil Museum by the Students of the State Center for Professional	
Education Newton Freire Maia. Pinhais - Paraná - Brasil	119
Claudia Moreira GARCIA, Ricardo Murilo ZANETTI	
Landscape-Ecological Zoning of Agricultural Areas in South Kazakhstan Region	128
G.N. NYUSSUPOVA, A.A. TOKBERGENOVA, K.B. ZULPYKHAROV	

The Largest Center of Non-Ferrous Metallurgy in Kazakhstan – The Issues of Sustainable Development of Zhezkazgan Monotown	140
Aliya S. BEYSENOVA, Kulash D. KAYMULDINOVA, Raikhan T. ISKAKOVA,	140
Duman T. ALIASKAROV, Nazerke Y. SHOPSHEKBAYEVA	
The Study of the Modern Geodynamical Processes of Caucasian Region	150
Tsetsilia DONADZE, Tinatin NANOBASHVILI, Giorgi DVALASHVILI, Tengiz GORDEZIANI, Teona TIGISHVILI, George GAPRINDASHVILI	
Causes and Impacts of Land Degradation and Desrtification: Case Study of the Republic	
of Kazakhstan	158
Aigul TOKBERGENOVA, Gulnara NYUSSUPOVA, Shnar KAIROVA, Lyazat KIYASSOVA	
Impact of Environmental Education at Bachelor's Level on the Environmental Attitude of	
Students	170
Esma KINA, Büşra TAKTAK, Sema GÜLER, Elif BOZDOĞAN	
Climatic Assessment of Sustainable Water Management in Melen River Basin (NW	
Turkey)	181
Hüseyin TUROĞLU	
Assessing the Suitability of Three Binary Change Detection Algorithms in A Coal Mine	
Area	191
Nazan KUTER, Semih KUTER	
The Ecology and Economic Value of Chestnut (Castanea sativa Miller) Communities in	
Aksu Village (Aydın – Nazilli) / Aydın-Nazilli Aksu Köyü Yakınlarındaki Kestane	
(Castanea sativa Miller) Topluluklarının Ekolojisi ve Ekonomik Değeri	200
Süleyman SÖNMEZ, Abdullah SOYKAN, Gökhan AKTAŞ	
Aproach to Preservation - Utilization to İğneada Longos Forests: Biosphere Reserves /	
İğneada Longoz Ormanları ve Ekosistemlerine Koruma-Kullanma Yaklaşımı: Biyosfer	017
Rezervleri	217
Murat ÖZYAVUZ, Bülent CENGİZ	
The Vitalization of Urban Life With Designs of the Recreation Areas / Rekreasyon Alan	226
Tasarımları ile Kentsel Yaşamı Canlandırmak.	220
Nurhan KOÇAN ve Ahmet ERGÜN	
Estimating Economic Values of Wood Production and Carbon Storage: A Case Study From Turkey	224
Fatih SİVRİKAYA, Mehmet PAK, Nuri BOZALİ	234
GEOGRAPHY EDUCATION	
Education in the Field of Geographic Information Science and Technology in Faculties of	
Geography in Poland: Example of the University of Łódź.	243
Iwona JAŻDŻEWSKA	
Educative Importance of Teaching Geography	252
A.S. AKASHEVA, K.ZH. DUISEBAYEVA, K.K. MAKASH	232
International Geography Olympiad (IGEO) Content & Comparing the Geography	
Curricula in Turkey to Other Countries that Participated in the Contest / Uluslararası	
Coğrafya Olimpiyatı (IGEO) İçeriği ve Türkiye'de Uygulanan Coğrafya Öğretim	
Programlarının Olimpiyatlara Katılan Ülkeler ile Karşılaştırılması	262
Çağdaş YÜKSEL, Mesut SÜZER	

The Use of 3D Simulation Method in Physical Geography Teaching in Secondary	
Education / Ortaöğretim Fiziki Coğrafya Konularının Öğretiminde 3D Simülasyon	-0
Metodunun Kullanılması	0
Halil Mesut BAYLAK	
Geography Teachers' Views Regarding Their Ethical Responsibilities / Coğrafya	
Öğretmenlerinin Etik Sorumluluklarına İlişkin Görüşleri	/
Recep AKSU, Mehmet Fatih KAYA	
How Should The Teaching-Learning Environment of An Effective Geography Lesson Be?	
/ Etkili Bir Coğrafya Dersinin Öğretme-Öğrenme Ortamı Nasıl Olmalıdır?	<i>;</i> 9
Mehmet Fatih KAYA, Recep AKSU	
Determination of Causes for Students' Failure on Map Information: A Case Study /	
Öğrencilerin Harita Bilgisi Konusunda Başarısızlık Nedenlerinin Belirlenmesi: Bir Durum	
Çalışması)2
Mehmet Fatih KAYA, Recep AKSU	
The Views of Teachers and Students on YGS and LYS Courses and Geography Lessons in	
the Secondary Schools / Ortaöğretim Kurumlarında YGS ve LYS Kurslarının ve Coğrafya	
Derslerinin Öğretmen ve Öğrenci Görüşlerine Göre Değerlendirilmesi	.8
Erol SÖZEN, Turhan ÇETİN, Ömer TÜRKSEVER	
Impact of Migration on Affective Life of Secondary School Students: Case of Ankara /	
Göçün Ortaokul Öğrencilerinin Duyuşsal Yaşantısı Üzerindeki Etkisi: Ankara Örneği	29
Ramazan BALKANLIOĞLU, Ali ÖZEL	
The Place of Economy Course in Geography Departments in Turkey and Economic	
Literacy of Prospective Geography Teachers / Türkiye'deki Coğrafya Bölümlerinde	
Ekonomi Dersinin Yeri ve Coğrafya Öğretmen Adaylarının Ekonomi Okuryazarlığı	;9
Yılmaz GEÇİT	
ENVIRONMENT	
Approaches For The Determination of Integrated Disaster Risks / Bütünleşik Afet	
Risklerinin Belirlenmesinde Örnek Yaklaşımlar	;3
Bekir TAŞTAN, Arif Çağdaş AYDINOĞLU	
Determination of Strain Zone of Marmara Region for Forecast of Earthquake Disaster /	
Deprem Afetinin Önceden Kestirimine Yönelik Olarak Marmara Bölgesi Gerilim Alanın	
Belirlenmesi	50
Engin GÜLAL, M.Fahri KARABULUT, İbrahim TİRYAKİOĞLU	
Monitoring of High-Rise Buildings within the Disaster Management System / Afet	
Yönetim Sistemi Kapsamında Yüksek Yapıların İzlenmesi	/0
Engin GÜLAL, Güldane OKU, A. Anıl DINDAR	
A Topic Which Should Be Considered at the Sustainable Usage of Turkey Agricultural	
Lands: Fertilization / Türkiye Tarım Topraklarının Sürdürülebilir Kullanımında Dikkat	
Edilmesi Gereken Bir Konu: Gübreleme	19
Nuran TAŞLIGİL, Güven ŞAHİN	
Importance of Afforestation For The Rural Landscape: Example of Malatya /	
Ağaçlandırma Çalışmalarının Kırsal Peyzaj Açısından Önemi: Malatya İli Örneği 39)2
Duygu DOĞAN, Atilla ATİK, Fürüzan ASLAN, Bülent YILMAZ	
Social Injustice in the Protected Areas: A Case From Rize Province / Korunan Alanlarda	
Sosyal Adalet: Rize İli Örneği 40)2
Faruk ALAEDDİNOGLU, Mehmet ŞEREMET, Serap AKSOY	

GEOMORPHOLOGY

Monitoring of Coastline Changes of Lakes in Arid Areas of Kazakhstan	412
Talghat TAUKENOV, Kanat SAMARKHANOV, Oketay SAGHYMBAY	
Some Morphometric Features of Nerodime River Basin (Kosova)	418
Valbon BYTYQI, Shpejtim BULLIQI	
Formation of Kemaliye Karstic Canyon, NE Turkey	429
Ibrahim ATALAY and Sabri KARADOĞAN	
Some Travertine Areas in Turkey: As A Touristic Attraction	440
Selahattin POLAT & Mehmet DENIZ	
Tourism Potential of Natural and Artificial Cave of Kırşehir / Kırşehir'in Doğal ve Yapay	
Mağaralarının Turizm Potansiyeli	454
Kadir TUNCER, Murat POYRAZ & Lütfi NAZİK	
Dipsiz Cave in Hassa (Hatay) (in Terms of Formation, Habitat and Gathering) / Hassa	
(Hatay) Dipsiz Mağara (Oluşumu, Habitatı Ve Toplayıcılık Yönüyle)	489
Ahmet ATASOY	
Geomorphological Factors in Location Selection of the Settlements in Dinar County /	
Dinar İlçesinde Yerleşmelerin Yer Seçiminde Jeomorfolojik Etkenler	502
Mehmet Ali ÖZDEMİR, Fatma Kafalı YILMAZ, Erdem GÜR, Okan BOZYURT	
Coastal Erosion of Kızılırmak Delta Between 2000 – 2015 / Kızılırmak Deltası'nda 2000 -	
2015 Yılları Arasında Gözlenen Kıyı Erozyonu	512
Murat ATAOL, M. Murat KÖLE	
Coastal Erosion of Yeşilırmak Delta Between 2000 – 2016 / Yeşilırmak Deltası'nda 2000	
- 2016 Yılları Arasında Gözlenen Kıyı Erozyonu	518
M. Murat KÖLE, Murat ATAOL	
Evaluation of Geomorphological Articles in Turkish Journals of Geography / Türkiye'deki	
Coğrafya Dergilerinde Yayınlanan Jeomorfoloji Konulu Çalışmaların Değerlendirilmesi	527
Seçkin FİDAN, İsmail Oğuzcan ÖZTÜRK, Furkan ÇORAPÇI, Hasan ÖZDEMİR	
Determining the Reflection of Tectonics on Morphology in Manav Stream Basin (NW of	
Bingöl) Using Morphometric Indices / Manav Deresi Havzası'nda (Bingöl Kuzeybatısı)	520
Tektoniğin Morfolojiye Yansımasının Morfometrik İndislerle Belirlenmesi	539
Vedat AVCI	
GIS & RS	
Methodical Peculiarities of Remote Sensing Data Processing of SPNT Land (On the	
Example of Ili Alatau Park Reserve)	552
V.N. UVAROV, Yerkin H. KAKIMZHANOV, ZH.K. MUKALIEV	
Application of Remote Sensing and GIS Technologies for the Inventory of Small Glaciers	
in Eastern Georgia	563
George KORDZAKHIA, Larisa SHENGELIA, Genadi TVAURI, Murman	
DZADZAMIA	
Geographic Information System for Assessing the Impact of Road Transport Emissions on	572
the City Environment	5/3
S. SAILARBEK, M.N. MADIYAROV	507
GIS Education and Research in Turkey	587
Dursun Zafer ŞEKER	-
Using GIS for Forest Road Network Design: A Case Study	595
Erhan ÇALIŞKAN	

Geostatistics for Environmental Assessment: "Where?", "When?" and "How To Apply?"	605
Open Source Geographic Information Science: A New Paradigm Hande DEMIREL	613
Creating Campus Information Systems of Marmara University (MUKBIS) by Using	
Geographic Information Systems (GIS): A Case Study of Göztepe Campus	619
Ali ÇEKER, Zafer KILIÇ, Rauf BELGE, Emre DUMAN	
The Use of Netcad in Selecting Forest Road Routes / Orman Yol Güzergâhı'nın	
Belirlenmesinde Netcad Sistemlerinden Yararlanma Üzerine Bir Araştırma	628
Erhan ÇALIŞKAN	
Investigating Sedimentologic Water Pollution Due to Coal in Black Sea By Geostatistical	
Modelling of Thermal Satellite Images / Termal Uydu Görüntülerinin Jeoistatistiksel	
Modellenmesi ile Karadenizdeki Kömüre Dayalı Sedimantolojik Su Kirliliğinin	
İncelenmesi	638
Hakan AKÇIN, Aliihsan ŞEKERTEKİN	
Analysing of 125-Year Coastal Region of Zonguldak City Using Object-Based	
Classification Methods / Nesne-Tabanlı Sınıflandırma Teknikleri ile Zonguldak İli	
Merkezine Ait 125 Yıllık Kıyı Şeridi Analizi	. 652
Aycan Murat MARANGOZ, Ali İhsan ŞEKERTEKİN, Murat ORUÇ, K. Sedar GÖRMÜŞ	
Orientation of UAV Images Using Worldview-2 Satellite Image and Generation of High	
Resolution Orthophoto & Digital Surface Model for Use in GIS / IHA Görüntülerinin	
Worldview-2 Görüntüsü Kullanarak Yöneltilmesi ve CBS İçin Yüksek Çözünürlüklü	
Ortofoto ve Sayısal Yükseklik Modeli Üretimi	664
Batuhan GÜLLÜDERE, Nusret DEMİR	
Determining Canopy Cover Percentage Using Airborne Lidar and Digital Aerial Photos /	
Havasal Lidar ve Sayısal Hava Fotoğrafları Kullanılarak Meşcere Kapalılığının	(())
Belirlenmesi	669
İbrahim ÖZDEMİR	
Stand Delineation in Riparian Zone Forests Using Rapideye Satellite Data / Dere Zonu	677
Ormanlarında Rapideye Uydu Verileri Kullanılarak Meşcere Tipi Ayrımı İbrahim ÖZDEMİR	0//
Geographic Information Systems (GIS) with Open-Source Software / Açık Kaynak Kodlu Yazılımlar ile Coğrafi Bilgi Sistemleri (CBS)	686
Can AYDAY, Nefise YAMAN, Kübra KESER, Levent SABAH	080
3D Modelling of 16th Region Mosque of DSI Ilisu Project by Terrestrial Photogrammetric	
Method and its Integration to Google Earth / DSI Ilisu Project by Terrestrial Photogrammetric	
Fotogrametrik Yöntemle 3B Modellemesi ve Google Earth Açık Kodlu Coğrafi Bilgi	
Sistemlerine Entegrasyonu	697
Mihraç ÖZEN, Aycan Murat MARANGOZ	0,7,1
Investigating Spatio-Temporal Changes of Kilimli District of Zonguldak City and Thermal	
Power Plants' Region Using Remote Sensing Techniques / Zonguldak İli Kilimli İlçesi ve	
Termik Santral Bölgesinin Zamansal Değişiminin Uzaktan Algılama Teknikleri	
Kullanılarak İncelenmesi	709
Mustafa USTAOĞLU, Aycan Murat MARANGOZ, Murat ORUÇ, Aliihsan	
ŞEKERTEKİN	

Traffic Accident Analysis of the City of Elazığ by Geographical Information System Ayse CAGLIYAN, Dundar DAGLI, Gulsen AYHAN	719
Capability of Cellular Automata-Markov Model in Land Use/Cover Change: A Case	
Study of Turkey	731
Fatih SİVRİKAYA, Nuri BOZALİ, Hüseyin BOZKURT	
Temporal and Spatial Analysis of The Interaction Between Urban Sprawl and Land	
Transformation in Different Urban Scales in Turkey / Türkiye'de Kentsel Yayılma ve	
Arazi Dönüşümü Etkileşiminin Farklı Kent Ölçeklerinde Zamansal ve Mekânsal Analizi	739
Serhat CENGİZ , Dicle OĞUZ, Sevgi GÖRMÜŞ	
Estimating Aboveground Biomass Using Remote Sensing Data and Geostatistics: A Case	
Study of The Southwestern Turkey	748
Nuri BOZALİ, Fatih SİVRİKAYA, Esra DİNÇ	
HUMAN GEOGRAPHY	
Information as Organized Diversity	788
Alina PARANINA, Roman PARANIN	
"Green Economy" in Kazakhstan: Opportunities, State and Prospects	798
Alihan MEDEU, Maulken ASKAROVA	
The Euro-Mediterranean Partnership. Trade and Political Balance in A Changing	
Geographical Space	808
Rosalina GRUMO	
Kazakhstan in the New Economic Zone of The Silk Road	816
Sharipjan M. NADYROV	
Around the Revitalisation of Post-Industrial Urban Spaces – Case Study: Metropolitan	
Association of Upper Silesia	823
Marta CHMIELEWSKA, Sławomir SITEK, Elżbieta ZUZAŃSKA-ŻYŚKO	
Suburbanization in Postindustrial Area: Case Study of the Silesia Metropolitan Region	835
Elżbieta ZUZAŃSKA-ŻYŚKO, Sławomir PYTEL, Wojciech KOMAN	
Kazakhstan and The Possible Use of Alternative Energy Sources	850
Gulmira E. BERDYGULOVA, D.I. DZHANGELDINA, A.N. BEIKITOVA	
Conflicts in the World Risk Threat in Central Asia	855
Alim T. MYLKAIDAROV, Roza Zh. KELINBAEVA, Laura B. KENESPAEVA	
Toponymic Approach in Scientific Research of Landscapes Associated with the Plant	
World	865
Kuat SAPAROV, Aigul YEGINBAYEVA, Emin ATASOY	
Causes of Migration in Countries of Central Asia	875
Kulzada DUYSEBAEVA, Atirkul AKASHEVA, Aizhan RYSKELDIEVA	
Demographic Study of Urbanization in I.R. Iran	883
Ali GHASEMI-ARDAHAEE' Reza MANAFIAZAR	
Functional Transformation of Settlements in Presheva Valley	897
Arsim EJUPI	
Regions and Cities of The Republic of Kazakhstan: Modern State, Development Trends,	
Problems and Prospects	906
Indira B. SARSENOVA and Assel S. IKANOVA	

Problems and Prospects of Sustainable Development of Largest Cities of The Republic of	
Kazakhstan: Case of Astana	915
Gulnara NYUSSUPOVA, Isolde BRADE, Damira TAZHİYEVA, Gaukhar AUBAKIROVA	
Stakeholder Involvement Toward River Restoration Movement: A Case Study in Code	
River, Yogyakarta City, Indonesia	926
Surani HASANATI & SURATMAN	
Quantifying Spatial Aggregation Patterns of Urbanization as an Indicator of Landscape	
Change	934
Hakan ALPHAN	
Impacts of Road Development and Quarrying Activities on Landscape Structure Hakan ALPHAN	942
Geographic and Demographic Distribution of Foreigners' Real Estate Acquisition in	
Turkey	949
Zeynel Abidin POLAT, Mehmet ALKAN	
Geographical Research of İdil District (Şırnak) Village Names / İdil İlçesi (Şırnak) Köy	
Adlarının Coğrafi Açıdan İncelenmesi	954
Abdulkadir GÜZEL & Mehmet ÖZCANLI	
A Spatial Analysis of Crimes Against Property in Siirt City / Siirt Şehrinde Mala Karşı	0.60
İşlenen Suçların Mekânsal Analizi	968
Adnan ALKAN	
The New Government Level in the Perspective of Geographical Dimensions: Multilevel	
Governance from Local to Global / Coğrafi Boyutlar Perspektifinde Yeni Yönetim	0.05
Düzeyleri: Yerelden Küresele Çok Katmanlı Yönetişim Bekir PARLAK	985
The Place and Importance of Turkish Cooperation and Coordination Agency (TIKA) and Yunus Emre Institute in Turkey's Use of Soft Power / Türk İşbirliği ve Kalkınma Ajansı	
(TİKA) ve Yunus Emre Enstitüsü'nün Türkiye'nin Yumuşak Güç Kullanımındaki Yeri ve	
Önemi	998
Erdal AKPINAR	
Bottled Water Production in Turkey: A Case Study of Bahçe (Osmaniye) / Türkiye'de	
Ambalajlı Su Üretimi: Bahçe (Osmaniye) Örneği	1013
Ersin Kaya SANDAL & Ramazan ÇİFTÇİ	
Development of Civil Initiative in Protected Areas: 'Green Road' Project / Korunan	
Alanlarda Sivil İnisiyatif Geliştirme: Yeşil Yol Projesi	1022
Faruk ALAEDDINOGLU, Mehmet ŞEREMET, Hümeyra ÇELIK	
The City of Migration, Not Camp The Geographical Position and Migration Policies of	
Turkey / Kamp Değil Göç Şehri: Türkiye'nin Jeopolitik Konumu ve Göç Politikaları	1035
Gülsün TAŞBUNAR	
The Emergent Spatial Effects of Shopping Malls: Eskişehir Tepebaşı District Sample /	
AVM' lerin Ortaya Koyduğu Mekânsal Etkiler: Eskişehir İl Örneği	1044
Işın ERDOĞAN	
Social and Spatial Effects of Urban Transformation Projects: A Case Study in Esenler -	
Istanbul / İstanbul - Esenler'de Uygulanan Kentsel Dönüşüm Projelerinin Sosyal Ve	
Mekânsal Etkileri	1053
Mehmet ANGIN, Taner KILIÇ	

Land Size of Bağlar (Diyarbakır) Central District According to Elevation Gradients and its Effect on Economic Activities / Bağlar Merkez İlçesinin (Diyarbakır) Yükselti	
Basamaklarına Göre Arazi Varlığı ve Ekonomik Faaliyetlere Etkisi 10 Mehmet ÖZCANLI)66
Analysis of Marriage Statisctics by Gepgraphic Regions in Turkey (2001-2014) / Türkiye'de Evlenmelerin Coğrafi Bölgelere Göre Analizi (2001-2014)	100
	100
Okan TÜRKAN, Barış TAŞ	
Natural Disasters That Devastate Nations in The Narrations of Sacred Books / Kutsal	104
Kitaplardaki Anlatılarda Kavimleri Yıkan Doğal Afetler	194
Selahattin ÇELIK	
The Importance of Anthracite and Usage in Terms of Energy Resources in Turkey /	112
Türkiye'de Enerji Kaynakları Açısından Taşkömürü'nün Önemi Ve Kullanım Durumu 11	113
Erol KAPLUHAN, Murat POYRAZ	
Analysis of Divorce Statisctics by Geographic Regions in Turkey (2001-2014) /	1 2 1
Türkiye'de Boşanmaların Coğrafi Bölgelere Göre Analizi (2001-2014) 11	131
Barış TAŞ, Okan TÜRKAN	
PHYSICAL GEOGRAPHY	
The Nepal Earthquakes, 2015 – Geography Specifics (Secondary Effects, Damages,	
Resilience) of The Destructive Seismic Events	140
Boyko RANGUELOV, Evdokia MICHAYLOVA, George MICHAYLOV	
Using Methods of Adaptive - Landscape System in Land Management 11	153
Dana K. SHOKPAROVA, Zheken U. MAMUTOV, Sanim B. BISSENBAEYVA	
Investigation of Tec Variation Induced by Geomagnetic Activity11	161
Samed INYURT, Cetin MEKIK, Omer YILDIRIM	
Binary Snow Mapping in Kurşunlu Forest Sub-District By Using Support Vector	
Machines	66
Semih KUTER, Nazan KUTER	
Sarayköy and Çivril (Denizli) Cases in the Effects of Topographical Variations on Climate	
/ Topoğrafik Çeşitliliğin İklime Etkisinde Sarayköy ve Çivril Örnekleri 11	177
Fatma KAFALI YILMAZ, Sema ÖZEN BAYRAKTAR	
Significance of Ecophysiographical Evaluation During Geodesign Process / Geotasarım	
Sürecinde Ekofizyografik Değerlendirmenin Önemi	193
Mehmet DEĞERLIYURT, Saye N. ÇABUK, Taki Can METIN, Alper ÇABUK	
Reviewing the Average Temperature and Rainfall Data in Terms of Climate Change in the	
Last 60 Years: A Case Study in the Mediterranean Cost of Turkey / Akdeniz Kıyı İllerinin	
Son 54 Yıllık Sıcaklık ve Yağış Ortalamalarının İklim Değişiklikleri Açısından	
Değerlendirilmesi	205
Ömer TÜRKSEVER, Erol SÖZEN, Turhan ÇETİN	
The Use of Analytic Hierarchy Process in The Analysis of Landslide Hazard and	
Vulnerability: The Rize Fındıklı Case / Heyelan Tehlike ve Zarar Görebilirlik Analizi İçin	
Analitik Hiyerarşi Yönteminin Kullanılması: Rize-Fındıklı Örneği	217
Yalçın ŞAHİN, Bekir TAŞTAN, Arif Çağdaş AYDINOĞLU	
The Effect of Local Ground Properties on The Earthquake Risk in Burdur / Burdur	·
Şehrinde Yerel Zemin Özelliklerinin Deprem Riski Üzerine Etkisi	224
Mehmet DEĞERLİYURT	

TOURISM

Assessment of Social Media Influence on Tourism Development in the Republic of	
Kazakhstan	1234
Zhannat ALIYEVA, Zaure KALIASKAROVA, Yeldar NURULY	
The Development Wellness-Tourism in The Pavlodar Region	1251
Altynbek ZHAKUPOV, Ordenbek MAZBAYEV, Emin ATASOY	
Organization Touristic Activities and Security of Recipients at Mudflow Processes	1257
B. IZENBAYEV, O. MAZBAYEV, A. SAIKEN, B. TASBOLAT, E. ATASOY	
Development of Tourism Along The Silk Way: On the Eaxmple of South Kazkahstan	
Reagion	1266
Ulzhalgas TOKBERGENOVA, Nazym ABDILDAYEVA	
A Wonder of Nature in Poland: Mazurlar Lake District / Polonya'da Bir Doğa Harikası:	
Mazurlar Göller Yöresi	1277
Emin ATASOY	
The Development Potential of Rural Tourism in The Surrounding and in the North of	
Izmir: Opportunities and Threats / İzmir Kuzeyi ve Yakın Çevresinde Kırsal Turizmin	
Gelişme Potansiyeli: Fırsatlar ve Tehditler	1302
Emre ATABERK	
Interdisciplinary Approach in Rural Tourism and Importance of Geography / Kırsal	
Turizme Disiplinlerarası Yaklaşım ve Coğrafyanın Önemi	1316
Füsun BAYKAL	
Tourism Potential of Gölyazı, Bursa / Gölyazı'nın Turizm Coğrafyası	1327
Yasemin ALTINGÖZ, Taner KILIÇ	
Assessment of Cultural and Belief Assets for Tourism Purpose: Giresun Central Town	
Example / Kültür ve İnanç Varlıklarının Turizm Amaçlı Değerlendirilmesi: Giresun	
Merkez İlçe Örneği	1332
İbrahim SEZER	

Problems and Prospects of Sustainable Development of Largest Cities of The Republic of Kazakhstan: Case of Astana

Gulnara NYUSSUPOVA¹, Isolde BRADE², Damira TAZHİYEVA¹, Gaukhar AUBAKIROVA¹

Abstract

Sustainable development of the modern city is an urgent task, which provides the high quality of the urban and natural environment. The purpose of this article is to study the problems and prospects of transition of major cities of Kazakhstan to sustainable development. Major cities of Kazakhstan being as the political, cultural and economic bridge between Europe and Asia, are performing a linking function in sustainable development of the whole country. The article focuses on the capital of Kazakhstan - Astana city. Astana is a young capital, which is developing dynamically transformed into a Smart City. The population of the capital of Kazakhstan from 1998 to 2014 increased from 326.9 thousand to 852.9 thousand people. In structure of population prevails the working age population (71.6%), there are high birth rate (29%) and low mortality (4.3%) of the population in the country. Research methods used in writing this article are: a comparative geographical, statistical, cartographic and GIS. Results of the study revealed the competitive advantages of development of the capital and the prospects for its further sustainable development. In accordance with the Strategic Plan of Sustainable Development of Astana city until 2030, Astana should develop as the capital, administrative and cultural center, as well as the center of innovation, the city of future - Smart City. In this connection it is necessary to stimulate the development of traditional industries and services outside of the city, improve the quality of life of population, and improve environmental living conditions.

Key Words: capital city, quality of life, sustainable development

INTRODUCTION

In the second half of the XX century activated participation of world cities in the movement related to sustainable development. The term "sustainable development" has a long history, beginning with the Declaration of the first UN Conference on the Environment (Stockholm, 1972) and works of the Club of Rome early seventies of the last century, when it was realized the connection between environmental problems, economic and social development of the state.

Sustainable urban development should ensure the creation of a beautiful and healthy city beloved by residents, providing full satisfaction of their needs.

The generally accepted in the world community the principles of sustainable development suggest that the economy is equally a need to focus on the needs of the present, and to preserve the ability of future generations to meet their own needs.

¹ Al-Farabi Kazakh National University, Almaty, Kazakhstan, E-mail: <u>gulnara.nyusupova@kaznu.kz</u> ²Leibniz Institute for Regional Geography, Leipzig, Germany

Sustainable development of the modern city - is a balanced stable socio-economic and environmental development, based on the rational use of the resource potential of the city, not exceeding the maximum permissible load on the environment and urban ecosystems.

Socio-economic processes, the structure of industrial production and specialization have a distinctly pronounced regional character and they are influenced substantial by territorial differences. In this connection there is need for special consideration of the problems of transition to sustainable development of individual regions: regions, cities and districts. Sustainable development strategy should be implemented in specific territories, as each territory has its own distinctive features: a set, scale and nature of the problems of sustainable development, approach to their solution, and the tools used to implement such approaches.

Astana – the young capital, which is developing dynamically, transformed into a Smart City. This is its comparative advantage compared to other major cities of Kazakhstan (Development Program of Astana city for 2016-2020, 2015). The main goal of the sustainable development of the Astana city is to increase the level and quality of life of population through the best use of internal and external factors that ensure the dynamic development of the economic and social sphere while preserving the reproductive potential of the natural complex.

Study Area

Concept of Transition of Kazakhstan to sustainable development for 2007-2024 defines the vision of principles, the basic mechanisms of achieving stability in all spheres of life of the republic (Concept of Transition of Kazakhstan to sustainable development for 2007-2024, 2006). This requires that economic, social, environmental and political factors of development have been integrated and treated as a single process aimed at increasing the quality of society.

The dynamic development of major cities at present provides for a presence of mechanism of effective management. In the construction of the concept of sustainable development of economy and social sphere of large cities the important role plays works of classics of economic scienceAt the root of the theory and practice of a market economy were J. Adams, A. Smith, D. Rikkardo, J. Keynes, M. Friedman, E. Dolan, P. Samuelson, A. Nordhaus, C. McConnell, S. Brue, R. Murphy. Theoretical, methodological and applied problems of the market economy rose in numerous works of Kazakh economists: N. Nazarbayev, A. Koshanov, K. Sagadiev, U. Baymuratov, E. Turkebayev et al.

Significant contribution to the research and problem solving of functioning management and development of large cities made by Russian scientists M. Branch, G. Golts, A. Gutnov, O. Kudryavtsev, G. Lappo, B. Horev, A. Treyvish. For foreign authors, whose works are of greatest interest include E. Atkinson, J. Stiglitz, V. Ostrom, Le Corbusier and others.

The severity of the issues related to sustainable development of large cities, as well as the morphology of the economic space, require their deep and thorough research. Despite the availability of publications, these issues have not been sufficiently addressed in the review of scientific developments and are the subject of constant debate among scientists. The need for an integrated, systematic approach to the problem of sustainable development of large cities, as well as the need for new theoretical and practical generalizations caused relevance, defined purpose and main objectives of the study.

It should be noted that research on sustainable development of large cities in Kazakhstan are under-represented. In our view, it is appropriate to draw the attention of

scientists and experts in the sustainable development issues of large cities such as Astana, which currently is promising basis for integration into the world economic community.

The current pace of development of the world economy placing new demands on the development of economic systems and determines the need for a holistic theoretical and methodological basis ensuring sustainable development of large cities, the study of problems of development of economy at the national level.

Cities - the most important links of the entire system of territorial organization of the population, framework of unified social and economic development of Kazakhstan. At the beginning of 2015, in 87 cities of Republic of Kazakhstan (including Baikonur, operating under lease of Russian Federation), 2 cities of the republic value, 38 regional and 47 district value, and in 30 settlements, with the status of settlements with urban population resided 9 868.6 thousand people (56.6% of the total population of the Republic of Kazakhstan).

MATERIALS AND METHODS

The information base served as the official data of the Committee on Statistics of the Ministry of National Economy of the Republic of Kazakhstan, the Departments of Statistics of Astana and Akmola region (http://www.stat.gov.kz, http://www.astana.stat.kz, http://www.akmola.stat.gov.kz).

To analyze the potential of Astana were examined data on socio-demographic and economic indicators of Astana city in dynamics for 1998-2014 years., Ie, for the period of formation and the becoming of the Capital.

For data processing were used software packages ArcGIS, DemProj, and module Statistical Analyst.

In writing the article were used as a common scientific and geographical methods: statistical and comparative geographical analysis, cartographic.

RESULTS AND DISCUSSION

1. Development dynamics of the large cities of the Republic of Kazakhstan

The population of the Republic of Kazakhstan at the beginning of 2016 amounted to 17 670.9 thousand people, including urban population of 10 066.7 thousand people, accounting for 57%.

In 2015, there were 87 cities in Kazakhstan, of which only three cities had a number of population of over 500 thousand people (Almaty, Astana, Shymkent). Number of cities with number of population over 100 thousand people - is 22, in which resided 43% of the population of the country (Demographic Yearbook of Kazakhstan, 2015, p. 7-10). The proportion of the population living in cities, especially large cities is constantly growing.

The vast majority of cities of Kazakhstan today presented the so-called "small" and "medium-sized" cities with a population of less than 100 thousand residents. In 2014, the number of small towns with population less than 50 thousand people was in Kazakhstan 59. The population of more than 50 thousand people, but less than 100 thousand people, to date, have cities such as Ridder, Baikonur, Balkhash, Satpayev, Kentau, Stepnogorsk, Zhanaozen, Shakhtinsk.

Almost all the "small" and "medium-sized" cities were characterized by population decline during the 1990s, mainly due to active migration due to the deteriorating economic situation and the social and living conditions of life (number of population of small towns, usually, depends on the state of the city-forming enterprises). Since 2002, in a number of such urban settlements there has been population growth (for example, the cities

Stepnogorsk, Balkhash, Zhezkazgan, Saran, Lisakovsk, Turkistan, Schuchinsk, etc.). However, at the present stage, there are the cities of regional and district values, where the number of population continues to decline (eg, Shakhtinsk, Aksu, Arkalyk, Ayagoz, Zyryanovsk, Ridder, Abay, Karkaraly, Aral), in which were registered 1423.5 thousand people (Nyusupova G.N., 2010, p. 147-151).

Today, Kazakhstan has the only urban "millionaire" – Almaty city. The number of population over 1 million people was formed in the Almaty city to the beginning of 1982. Thus, Almaty is the only metropolis in Kazakhstan. During the period from 1989 to 2015 the population of Almaty increased by 582 thousand people from 1 121.4 thousand to 1 703.5 thousand people (Table 1). Especially rapidly Almaty city developing since 2001. The share of the population of the Almaty city in the number of urban population of Kazakhstan is also increasing: in 1989 it amounted to 11.9%, then from 1999 to 2002. - 13.4%, in 2009 15.7%, in 2015 - 17.3%. There are the data of the official statistics, but in Almaty city focused sufficiently large number of unregistered population (migrants from other regions and rural areas, migrant workers from neighboring countries and others.). According to the 2015 data in Almaty city the number of population is 1 703.5 thousand people, and in Almaty agglomeration about 2.5 million people.

		r	r	r
Cities	1989	1999	2009	2015
Astana	276003	326939	613006	872655
Almaty	1121395	1128989	1365632	1703481
Aktobe	252978	253088	391669	450154
Atyrau	147234	142497	240570	302242
Aktau	160744	143396	169809	185876
Zhanaozen	48300	48871	113014	140641
Karagandy	507318	436864	460039	498055
Kokshetau	135424	123389	147295	159488
Kostanay	223558	221429	214961	231911
Kyzylorda	150425	157364	230422	277810
Pavlodar	329681	300503	336810	358895
Petropavl	239606	203523	202454	216234
Rudnyi	125245	109515	122980	130103
Semey	317112	269574	324492	343523
Taldykorgan	118623	97996	146844	165290
Taraz	303961	330125	320634	362993
Temirtau	213551	170481	176496	185533
Turkistan	77692	102505	142899	256924
Oral	199522	195459	247236	288400
Oskemen	322221	310950	314953	333350
Shymkent	380091	423902	603499	885799
Ekibastuz	135006	127197	125012	152762

Table 1: Dynamics of number of population of major cities of Kazakhstan, people

Source: Compiled by authors based on Committee of Statistics data (The Committee of Statistics of the Republic of Kazakhstan, 2016).

Significant population growth of Almaty city was due to suburbs. The high density of rural settlements, their proximity and the expansion of the area around Almaty city, played a crucial role in deciding on the inclusion of the villages and towns in the city limits. Active development of Almaty neighborhoods by building houses, cottages also played a role in getting the status of the city of nearby villages. Especially these processes developed rapidly the past 15 years, which contributed to the expansion of the limits of the urban agglomeration. Only in 1999, expanding the boundaries of the Almaty city has led to an increase in population of 8.7 thousand people. And in 2014 the expansion of the city limits was 23.2 ha, as a result of number of population increased by 94.1 thousand people.

Dynamics of the number of population of Astana city represents special interest. Astana in 1997 became the capital of the Republic of Kazakhstan. Since that time, the city is experiencing, so to speak, "urban boom." The constant influx of population in Astana leads to the fact that the city's population is growing very rapidly. Thus, from 1989 to 2015 the number of population of Astana increased 3.2 times (from 276.0 thousand to 872.7 thousand people). Accordingly, increased and its share in the urban population of the Republic: in 1989 - 2.9%, in 1999 - 3.9%, in 2009 - 7%, in 2015 - 8.8%. Capital status gives Astana additional attractiveness, both for internal migrants as well as for migrant workers from other countries, foreign investors, businessmen, entrepreneurs of different level and tourists. Focusing in the city a large number of population of young ages contributes to increase its numbers and by birth. In addition, people are seeking different options of resettlement in the capital itself.

It should be noted that only since 2005, Astana has become the second most populous city in Kazakhstan. In the period from 2000 to 2004 inclusive, the second place by largest population held Shymkent city. Since 2000, the Shymkent city by number of population has moved into second place in the republic, "displacing" the Karagandy city to the third place, which for many years was regarded as the second city in Kazakhstan by number of population and in terms of socio-economic development (since 2001 population of Karagandy becomes smaller than population of Astana). By the beginning of 2003 the number of population of Astana city has exceeded 500 thousand people. Although in the preparation of a master plan development of the capital it was assumed that the half-million mark the city will reach only by 2010, and all projects were associated with this target population. To date, the number of population of Astana city is 872.7 thousand people.

Although, in the first years of the transfer of the capital (1997-2000 years) a number of rural settlements have been introduced in the metropolitan area (conurbation), in the near future a significant growth in the number of citizens due to the inclusion of new rural settlements is not expected. At this time around Astana city there is no zone of closely spaced rural settlements. Nevertheless, in comparison with 1997, there has been an increase in urban areas in 2.7 times, that achieved by the development of new, uninhabited area.

To date, dynamically developing large cities of Kazakhstan (in addition to the Almaty and Astana) are Karagandy, Shymkent, Aktobe, Atyrau, Taraz, Oral, Oskemen.

2. Problems and prospects for sustainable development of the Astana city

Under the sustainable development of Astana city is understood the continuous improvement of quality of life of population. The concept of quality of life is determined primarily by the presence of the work and the appropriate remuneration, the state guaranteed minimum package of health services, education and social welfare, environmental quality and engineering infrastructure, public safety, political stability (Strategic Plan for Sustainable Development of Astana city until 2030, 2006).

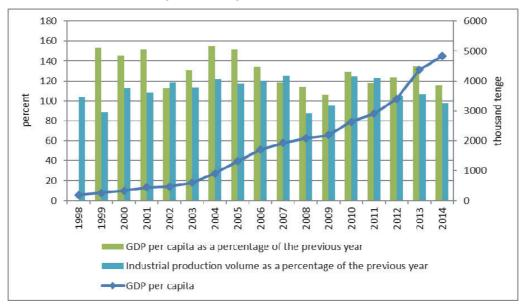
At the same time, priority in achieving sustainable development of the city is given to the person providing the worthy conditions of life and development as a person.

2.1. Development of Urban Economics

The desire of the city to the development of a diversified economy, the introduction of information technologies, innovations implies a high rate of growth of all sectors of the economy: industry, construction, retail and wholesale trade, transport and communications, and other types of services that will allow Astana in 2030 to become one of the thirty the most competitive cities in the world.

Acquiring the status of capital city of Astana marked the prospects for the development of its economy. At the end of 2014 the volume of gross regional product of Astana city amounted to 4 023.8 million tenge, for the city accounting for 10.3% of total GDP. In the structure of GRP the largest share occupy trade and services (86.8%), including the services - 64.2%, wholesale and retail trade - 22.6%. The share of industrial production and construction is 3.6% and 9.6% respectively.

The volume of GDP per capita by the end of 2014 amounted to 4 826.6 thousand tenge, which is twice the average for the country (2 258.1 thous. tenge). Nominal growth of this indicator in comparison with the year 2013 (4376.1 thousand tenge) was 10.3%, an increase in 2012 (3396.1 thousand. tenge) 42% (Figure 1).



Source: Compiled by authors based on data of Department of Statistics of Astana (The Department of Statistics of Astana, 2016).

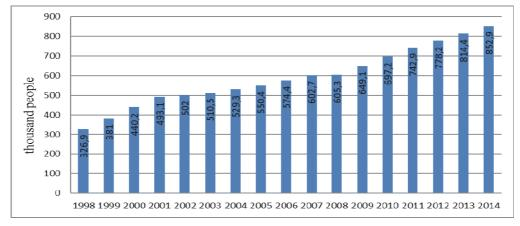
Figure 1: Dynamics of the major economic indicators of Astana for 1998-2014 years

During the study period (1998-2014) industrial output increased from 20.2 billion tenge in 1998 to 344.7 billion tenge in 2014. The growth index in 2013 relative to 2012 was 6.7%, there was a decline of up to 2% in 2014.

2.2. Socio-demographic indicators of the development of the city

The dynamics of the total number of population of Astana city for 1998-2014 years was generally positive. The number of population in 2014 was 852.9 thousand people. Compared

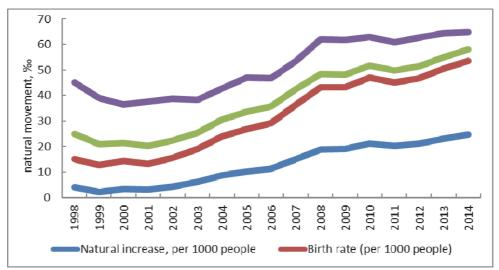
to 1998 the population increased by 526 thousand people, or by 160.9%, from 326.9 thousand people in 1998 to 852.9 thousand people in 2014 (Figure 2).



Source: Compiled by authors based on data of Department of Statistics of Astana (The Department of Statistics of Astana, 2016).

Figure 2: The number of population of Astana city for the 1998-2014 years

At the same time the natural increase rose from 4 per 1,000 people in 1998 to 24.7 per 1000 in 2014. The natural increase of the population during the study period underwent various changes, if in 1998 the natural growth rate was 4‰, followed by a decline to 2.1‰ in 1999. Since 2001, the indices of natural population growth had a positive upward trend (Figure 3).



Source: Compiled by authors based on data of Department of Statistics of Astana (The Department of Statistics of Astana, 2016).

Figure 3: Natural movement indicators of population of Astana for the period 1998-2014 years

This is due mainly to the rapid increase in the birth rate, which increased by 2.5 times since 1998, this figure increased from 11‰ to 28.96‰ in 2014 (3rd place among the regions,

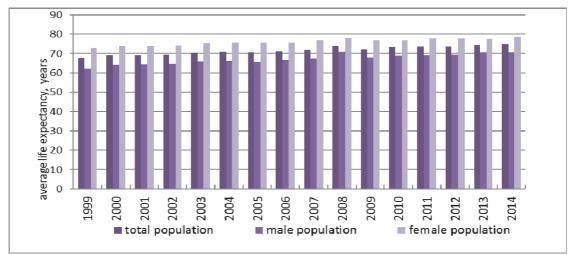
the average for the Republic of Kazakhstan - 23.2‰). The rate of growth birth in Astana generally showed stable positive dynamics only since 2002. The birth rate in 2014 increased in comparison with 1998 at 17.96 births per 1,000 people, as compared to 2004 per 13.59‰.

Indicators of population mortality of Capital decreased from 1998 to 2014 to 56.7% from 9.9 to 4.28 deaths per 1.000 population (the average for the Republic of Kazakhstan the figure is -7.65%) and is the lowest in Kazakhstan. In the structure of causes of mortality the largest share takes circulatory system diseases, from which in 2014 died 1193 persons or 33%.

Infant mortality – one of the basic statistic indicators of demography and is an important characteristic of the general state of health and living standards of the population of the country.

In 2014 in the republic were registered 3,868 dead infants up to 1 year. And in the capital, the infant mortality rate in 2014 was - 6.87 cases per 1,000 live births, compared with 1998 this figure was reduced by 2.9 times. So, in 1998 the infant mortality rate was 20.2‰. The main cause of infant mortality is conditions originating in the perinatal period.

The indicators characterizing longevity, is the average life expectancy at birth. Average life expectancy of population in Astana for the period 1999-2014 years increased by 7 years, from 67.58 to 74.89 years. Since 1999, in the city there was an increase in life expectancy, but it also was not stable and uniform. If from 1999 to 2008 years average life expectancy has increased significantly, in 2009 the growth rate of ALE decreased. In general, from 1999 to 2014 the average annual rate of increase in life expectancy was 0.5 years.



Source: Compiled by authors based on data of Department of Statistics of Astana (The Department of Statistics of Astana, 2016).

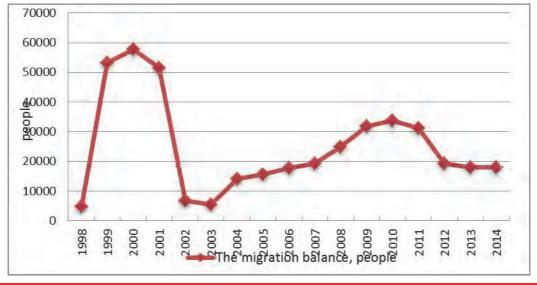
Figure 4: Average life expectancy of population in Astana city for the 1999-2014 years

In the period 1999-2014 average life expectancy has increased in the whole country by 7.31 years, for men - by 8.44 years and for women by 5.8 years.

Average life expectancy of population in Astana in 2014 was 74.89 years, including 70.62 years for men and women - 78.54. As seen in Figure 4, the average life expectancy for men is lower than in women, and the difference is 7.9 years (Figure 4).

Migration population growth in capital during the period 1998-2014 years was positive, and the balance of migration has increased more than 3.7 times (from 4816 to 17 880 people). The rate of migration growth annually in the order of 17-19 thousand people. For example, in 2014 balance of migration amounted to 17.9 thousand people (2nd place among the regions after the Almaty city, where it was 22.1 thousand people), of which 70.8% are working-age population and 23.5 % - younger than working age.

To the Astana city population mostly comes from Akmola, South Kazakhstan, Karagandy, East Kazakhstan regions and Almaty city.



Source: Compiled by authors based on data of Department of Statistics of Astana (The Department of Statistics of Astana, 2016).

Figure 5: The migration balance of Astana city for the 1998-2014 years (people)

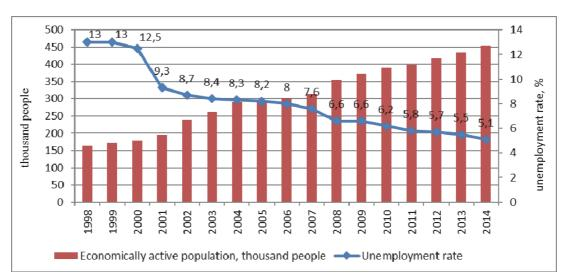
Coverage by education of population of the capital of the aged 6-24 years is one of the main indicators of the level and quality of life in the Republic of Kazakhstan.

Analysis of changes in the values of total enrollment proportion of the population aged 6-24 years for the 1999-2014 years showed that at the present time in Astana 74.9% of the population aged 6-24 years covered by training, compared with 1999, this index increased of 28%.

In Astana there is the largest total share of enrollment of the population by education aged 6-24 years marked in 2008 - 91.5%. The level of education of the population aged 6-24 years has become much increase from 2000 to the present.

The economically active population in the Astana city in absolute terms has increased over the period of 1998 - 2014. Number of active population increased from 164.2 thousand people to 454.6 thousand people.

Unemployment is extremely important and multi-faceted sphere of economic and social life. The unemployment rate in the capital has decreased significantly over the 1998-2014 years. As compared with 1998 in 2014 the unemployment rate decreased by more than two and a half times (from 13% to 5.1%). And it is lower than average republican population which is 6% (Figure 6).



Source: Compiled by authors based on data of Department of Statistics of Astana (The Department of Statistics of Astana, 2016).

Figure 6: Economically active population and unemployment rate of Astana city for the 1998-2014 years



Source: Compiled by authors based on data of Department of Statistics of Astana (The Department of Statistics of Astana, 2016).

Figure 7: Average appointed monthly pension and share of the population with incomes below the subsistence level

The main indicators of social security determining the level of socio-economic development of any country is the size of pensions and social benefits. Since 1998, the pension system in Kazakhstan has moved from the distributive to the cumulative operating principle.

In Astana, from 1998 until 2003, ie, 5 years increased the average size of pensions in twice (from 4 269 tenge to 8 572 tenge). And for 10 years (1998 -. 2015), this figure increased by 4 times (from 4269 tenge to 16 500 tenge).

Over the pension reform years (1998-2009) the average size of pensions in Astana increased by 16 718 tenge. In 2014, this figure reached up to 44 941 tenge and in comparison with 1998 increased by 10.5 times.

An analysis of the proportion of people with incomes below the subsistence level in Astana shows that since 2001 there was a marked decrease in the proportion of the population with incomes below the subsistence minimum, if their share in 2001 was 7.7% of the total population, in 2014 their share was 0.4%, which 7.3 times lower than in 2001 (Figure 7).

CONCLUSION

In accordance with the Strategic Plan of Sustainable Development of Astana city until 2030, Astana should develop as the capital of administrative and cultural center and center of innovative technologies, the city of future - Smart City. In this connection it is necessary to stimulate the development of traditional industries and services outside of the city, improve the quality of life of population, improve environmental living conditions.

Results of the study revealed the competitive advantages of the capital and the prospects for its further sustainable development.

Currently, in Astana implemented a large number of regional programs of socioeconomic development of the city.

Astana is located in the center of the country and is geographically centrally located transportation hub of rail and road networks. In the long term there is a real opportunity to significantly improve its place in the international air transport.

The favorable geopolitical position of the capital is determined by the position, which today holds Kazakhstan in Central Asia and in international community, according to two factors: firstly, it's significant reserves of natural resources; secondly, the "advancement" of Kazakhstan in political, economic and social spheres in comparison with its neighbors, making it the undisputed leader and reliable partner in the region.

REFERENCES

- Development Program of Astana city for 2016-2020 (2015). Annex to decision of Maslikhat of Astana city on December 11, 2015, № 427/61-V.
- Concept of Transition of Kazakhstan to sustainable development for 2007-2024 (2006). Available at http://adilet.zan.kz/rus/docs/U060000216_. Last Accessed 20 April 2016.

Demographic Yearbook of Kazakhstan (2015). Statistical Yearbook, Astana, 262.

- Nyusupova G.N. (2010). Research problems of sustainable development of large cities: Journal "Proceedings of SKSU", Shymkent №1(19), 147-151.
- The Committee of Statistics of the Republic of Kazakhstan available at <u>http://www.stat.gov.kz</u>. Last Accessed 20 April 2016.
- Strategic Plan for Sustainable Development of Astana city until 2030 (2006). Center for Sustainable Development of the capital, Astana, 12-62.
- The Department of Statistics of Astana available at <u>http://www.astana.stat.kz</u>. Last Accessed 20 April 2016.
- The Department of Statistics of Akmola region available at <u>http://www.akmola.stat.gov.kz</u>. Last Accessed 20 April 2016.